# CITY OF BURNABY

PLANNING AND BUILDING REZONING REFERENCE #17-10014 2018 JANUARY 24

#### **ITEM #06**

### 1.0 GENERAL INFORMATION

1.1 Applicant: City of Burnaby

4949 Canada Way Burnaby, BC V5G 1M2

1.2 Subject:

Application for the rezoning of:

Lot 41, District Lot 155a, Group 1, New Westminster District Plan

28537

From:

P2 Administration and Assembly District

To:

A2 Small Holdings District

1.3 Address:

7647 Willard Street

1.4 Location:

The subject site is located at the southwest corner of Willard Street

and 15th Avenue (Sketches #1 and #2 attached).

1.5 Size:

The property is irregular in shape with a frontage of 73.02 m and a

total area of approximately 4,178.5 m<sup>2</sup> (44,977 sq. ft.) (subject to

survey).

1.6 Rezoning

The purpose of the proposed rezoning bylaw amendment is to bring

the subject property into conformance with the adopted Big Bend

Development Plan's land use designation.

# 2.0 NEIGHBOURHOOD CONTEXT

Purpose:

The subject property is located on the west side of Willard Street, between 14<sup>th</sup> Avenue and 15<sup>th</sup> Avenue, in the Big Bend Development Plan area. To the south-west and south-east of the subject site are City-owned properties used for agricultural purposes with properties improved with various agricultural uses beyond. To the north-east across Willard Street are vacant City-owned properties. To the north-west are vacant properties designated for agricultural uses:

#### 3.0 BACKGROUND INFORMATION

3.1 In 1950, Globe Foundry Limited, a metal casting/processing facility, was established on the subject property. The property was subsequently zoned M3 Heavy Industrial District in accordance with this industrial use when the 1965 Burnaby Zoning Bylaw was established.

- In 1972, Council adopted the Big Bend Area Study: Proposed Development Plan as the basis for further undertakings towards the implementation of the primary goals and objectives outlined for the Big Bend area. In 1975, the City undertook an area rezoning process of several properties in the Big Bend Development Plan area (Rezoning Reference #37/75), including the subject property. As part of this rezoning, it was noted that due to the existing industrially-filled condition of the subject property, it was determined at the time that the property be rezoned to the P2 Administration and Assembly District. On 1976 June 07, Council gave Final Adoption to Rezoning Reference #37/75 regarding the subject property. At the time of the adoption of the rezoning bylaw amendment, the existing industrial building retained legal non-conformity.
- 3.3 The foundry operations remained active on the property until late 2011. In May of 2012, Globe Foundry's business licence account was closed as a result of non-payment for their 2012 business licence. In early 2014, the foundry building on the property was severely damaged by fire and was deemed unsafe for occupancy. At its meeting of 2014 April 28, Council authorized staff to remove and dispose of all buildings, materials and debris on the property, at the expense of the property owner. This occurred after the Licence Office confirmed that the property was in violation of the Burnaby Unsightly Premises Bylaw and contact with the property owner was unsuccessful. At its meeting of 2017 April 24, Council again authorized staff to remove and dispose of additional materials and debris on the site as a result of a large amount of dumping occurring on the site, at the expense of the property owner. At the time, records showed that the company had been formally dissolved, and the property was delinquent of taxes and had been escheated to the Province, with Globe Foundry Limited listed as the registered owner of the property at the Land Title Office.
- In the spring of 2017, the property was acquired by the current owner after all of the taxes and fees payable in respect of the property were satisfied.
- 3.5 The City is initiating this rezoning in order to bring the subject property into conformance with the land use designation for surrounding sites identified in the adopted Big Bend Development Plan.

# 4.0 GENERAL INFORMATION

4.1 This City application is requesting to rezone the subject property from P2 Administration and Assembly District to A2 Small Holdings District. The purpose of the proposed rezoning bylaw amendment is to bring the property in the Big Bend Development Plan into conformance with the agricultural land use designation of the adopted Community Plan. Redevelopment under the prevailing P2 District zoning for institutional uses is not considered appropriate in the area given the stable agricultural and residential character that has been established since the 1975 rezoning, which precluded redevelopment of a new industrial use following termination of the globe foundry use.

- 4.2 The A2 District is consistent with the property's agricultural land use designation identified in the Official Community Plan and the Big Bend Development Plan. The A2 District permits single-family dwelling uses, various agricultural uses, including, greenhouses and nurseries, and various uses related to domestic animal possession. As such, any future development on this property would be in conformance with the community plan land use designation and this zoning district, and consistent with the prevailing agricultural and rural residential uses in this area. While it is noted that the lot is within the boundaries of the Agricultural Land Reserve, the lot is not of sufficient size to support rezoning the surrounding A1 Agricultural District.
- 4.3 As noted, the property is currently vacant. Due to the historical industrial use of the property, the property owner will need to submit a Site Profile for the property, relative to the contaminated sites regulations, prior to any issuance of future development applications by the City.
- 4.4 As no development is proposed, there will be no servicing requirements in connection with this rezoning.
- 4.5 A tributary for Jerry Rogers Creek is located to the east of the subject site across Willard Street. If development of the subject site is proposed in the future, the streamside protection provisions of the City's Zoning Bylaw would be applied to this segment of the tributary.
- 4.6 The proposed prerequisite conditions to the rezoning will be included in a future report.

# 5.0 RECOMMENDATIONS

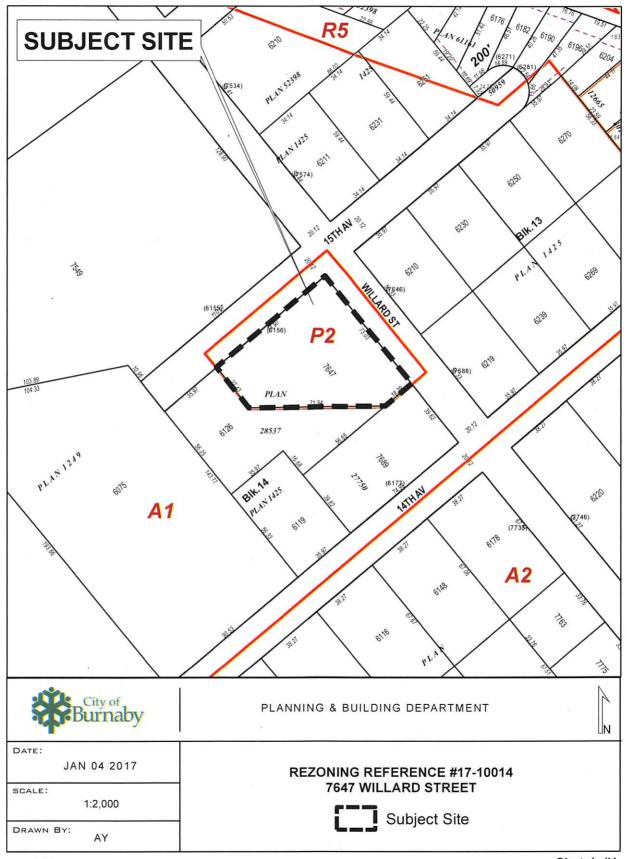
- 1. THAT the Planning and Building Department be authorized to continue to work towards the City initiated rezoning of the subject property, in line with the Big Bend Development Plan, for presentation to a Public Hearing on the understanding that a more detailed report will be submitted at a later date.
- 2. THAT a copy of this report be forwarded to the owner of the subject property, 1018527 BC Ltd., 307-6330 Fraser Street, Vancouver, BC, V5W 3A4.

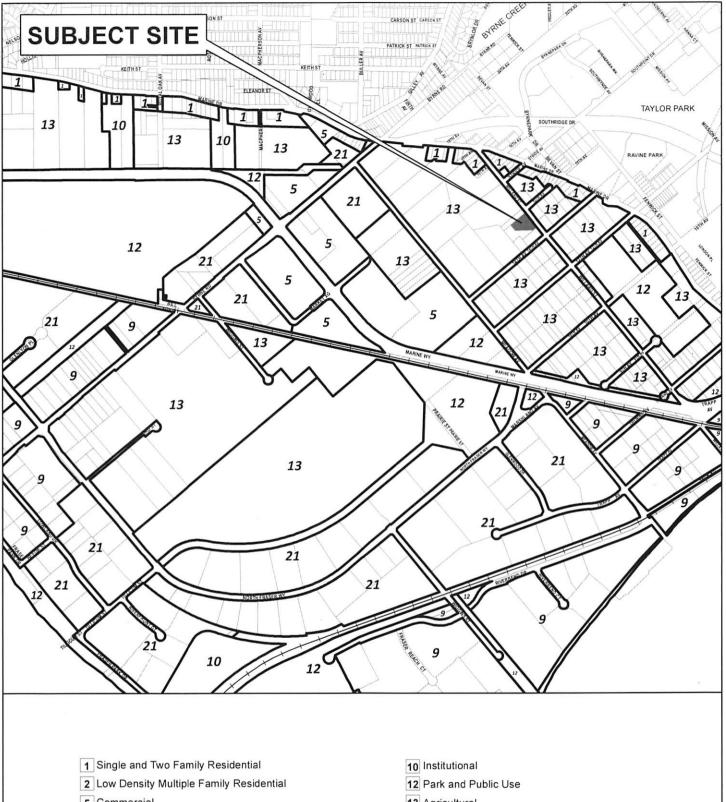


Attachments

cc: Director Engineering

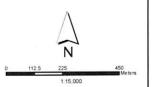
City Solicitor City Clerk





- 5 Commercial
- 9 Industrial

- 13 Agricultural
- 21 Big Bend Business Centre





PLANNING & BUILDING DEPARTMENT

Big Bend Community Plan