

Transportation Committee
April 16, 2025

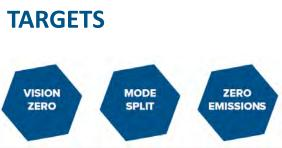


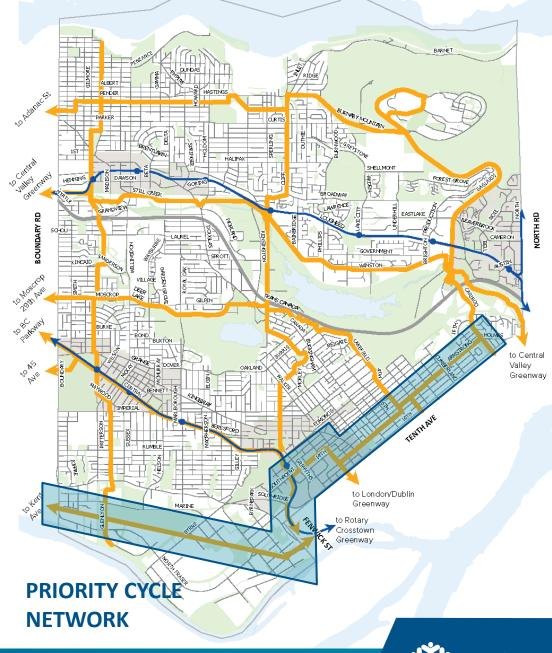
# **POLICY CONTEXT**

#### **Connecting Burnaby**

Burnaby Transportation Plan







# **OBJECTIVE**

To provide a **complete**, **safe** and **comfortable** cycling network for people of all ages and abilities

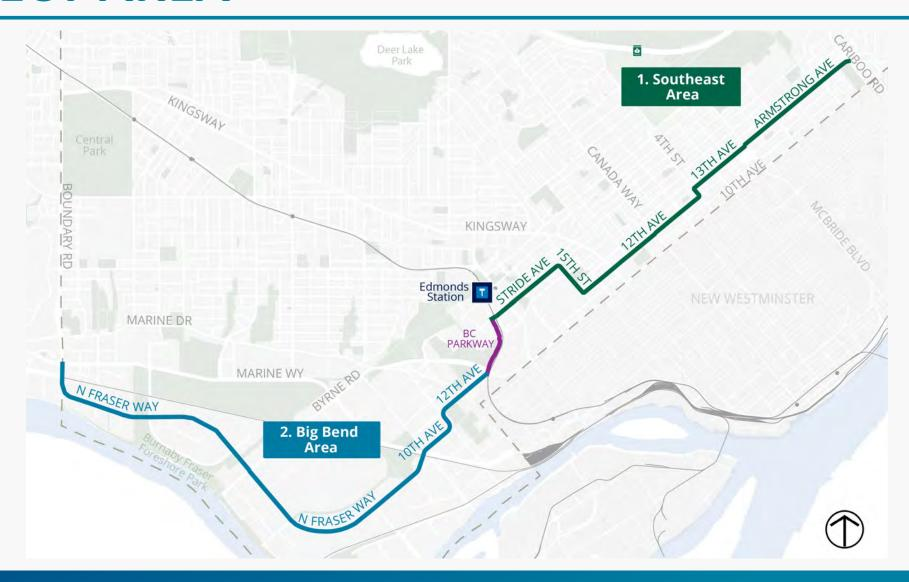


# **ALL AGES AND ABILITIES**

- Protected bicycle lane
- Multi-use pathway
- Neighbourhood bikeway



# **PROJECT AREA**

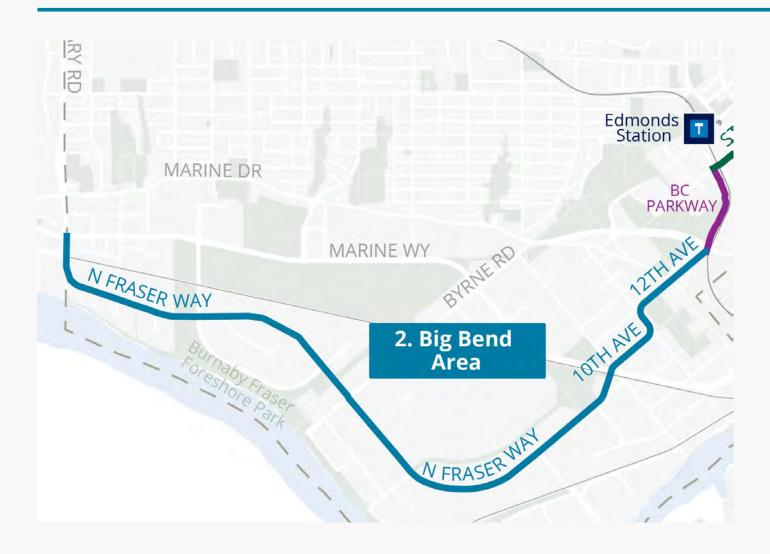


# **SOUTHEAST AREA**



- Existing cycling route
- Neighbourhood bikeways
- Primarily residential
- School frontages
- Short-cutting traffic

### **BIG BEND AREA**



- Informal cycling route
- Primarily industrial and commercial
- Heavy truck traffic
- Regional parks and waterfront

### PUBLIC ENGAGEMENT



#### Phase 1

- March April 2025
  - Online survey
  - Interactive mapping
  - Pop-up events
  - Targeted engagement with local businesses

#### Phase 2

• Fall 2025



### PROJECT TIMELINE

